

Report IAEG-SDG

The aim of the report was to assist the countries in using geospatial information for monitoring and reporting the progress toward the UN SDGs and helping them achieve the 2030 Agenda.

Roadmap Phases

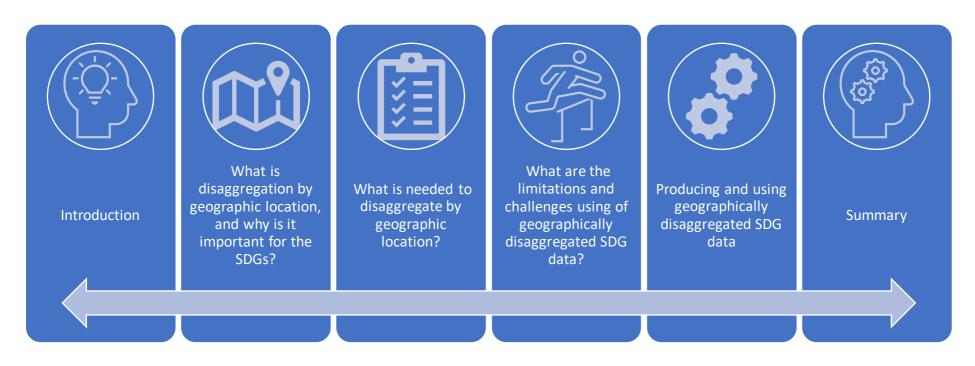
- -> Phase 1: Prepare and Plan
- -> Phase 2: Design, Development and Testing



-> Phase 3: Producing, measuring, monitoring and reporting geospatially enabled SDG indicators

Report IAEG-SDG

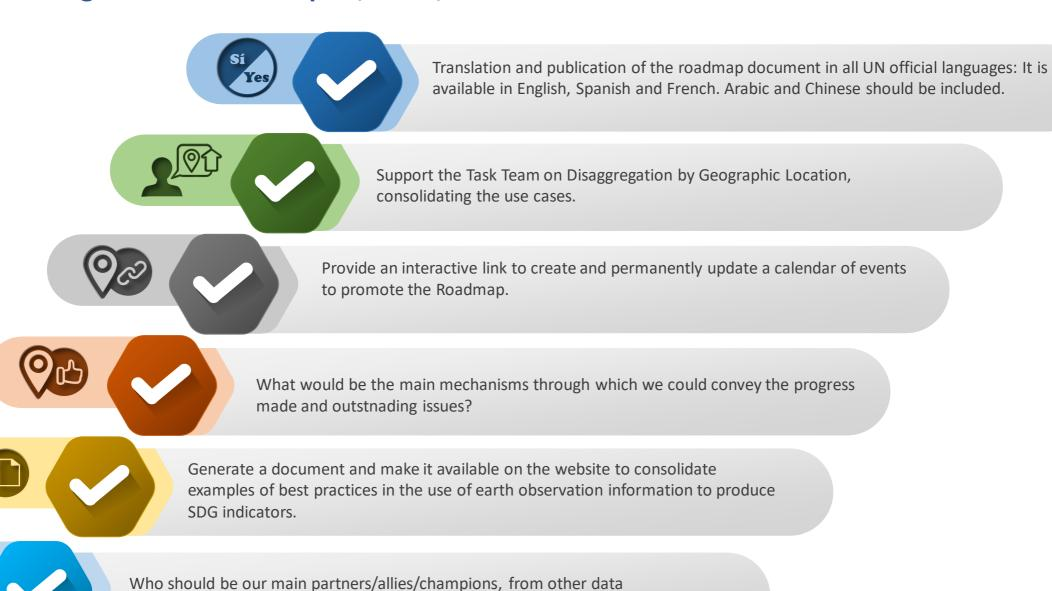
White Paper on Disaggregation by Geographic Location



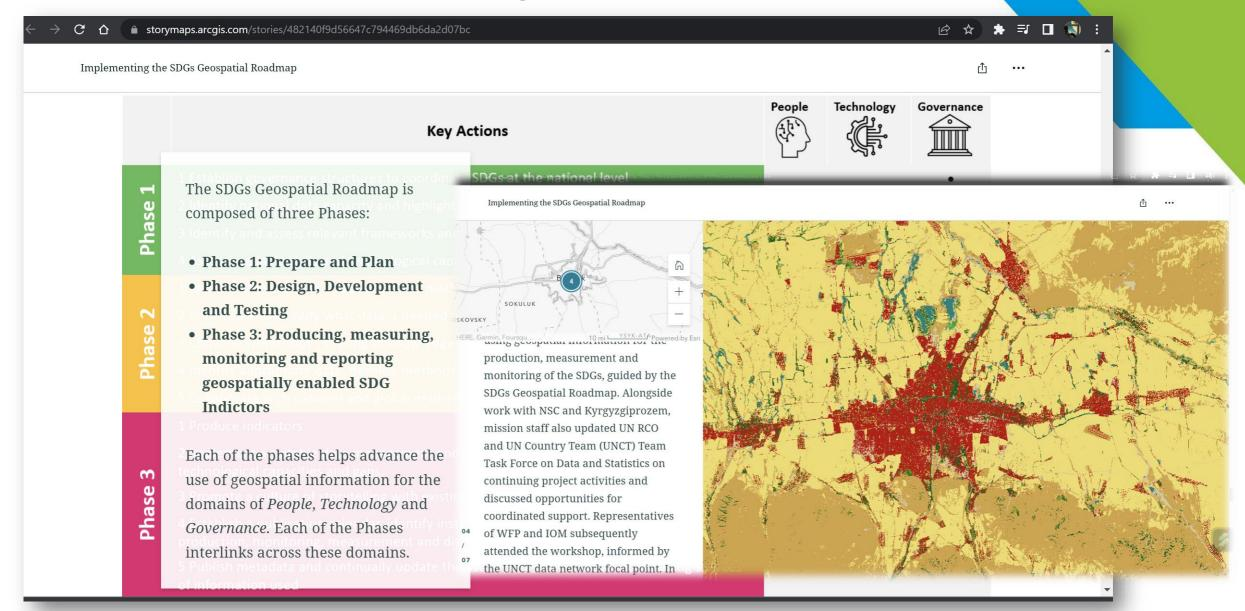
Disaggregation by geographic location helps to illuminate data implicit trends and patterns, making SDGs actionable at the local level following the UN universal principle of "leaving no one behind".

Communicating the various examples, cases, and contributions

communties?



Dissemination of services and products



Thanks