The tenth year of the EG-ISGI Taking Stock - Looking Forward

Mr. Claudio Stenner, IBGE, Brazil

7th Meeting of the Expert Group on the Integration of Statistical and Geospatial Information 1-2 Dec 2022



A Basis for Taking Stock





WHAT DOES THE EG-ISGI DO?





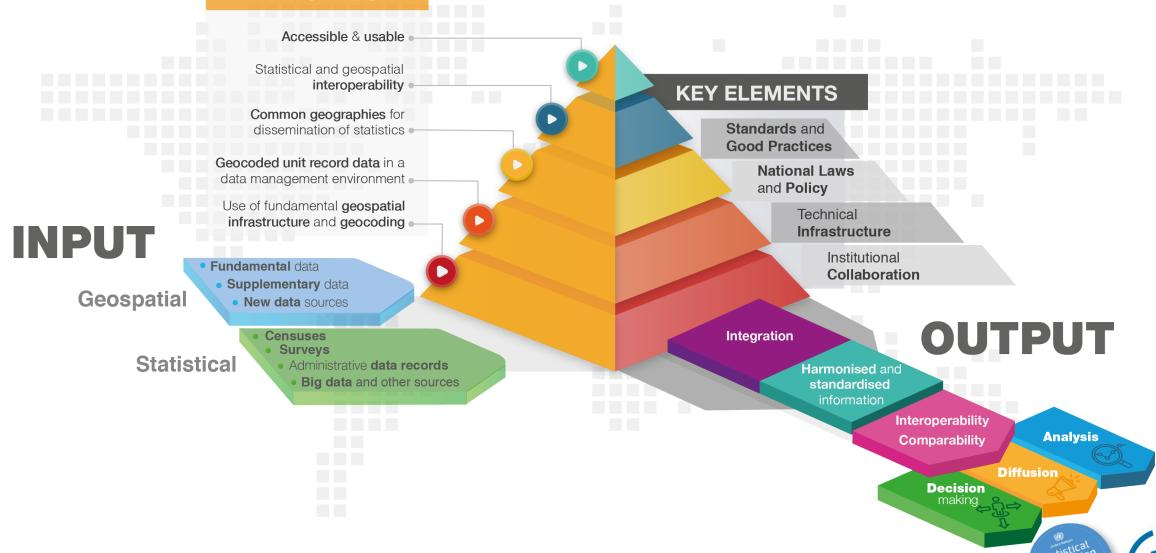






THE GSGF — THE ANCHOR FOR THE EG-ISGI

PRINCIPLES



United Nations Expert Group on the Integration of Statistical and Geospatial Information



Our History Our Path to Today

Co-Chairs of the EG-ISGI

2013 -Ms Gemma van Halderen, Australia

2017 Mr Rolando Ocampo, Mexico

2017 -Mr Martin Brady, Australia

Ms Paloma Merodio, Mexico 2019

2019 -Ms Kathrin Gebers, Germany

Mr Alex Mudabeti, Namibia 2021

2021 -Mr Alex Mudabeti, Namibia

2022

2022 -Co-chairs elect Lorraine NcNerney, Ireland Claudio Stenner, Brazil

2019

GSGF Adopted

2022

GSGF Implementation **Guide Endorsed**



2015

GSGF Proposed

GUIDANCE TO IMPLEMENT THE GSGF

Translations of the GSGF

- Chinese, French and Spanish have been finalized
 - Thanks to China (Chinese Mandarin), Canada and UNECA (French)
 Mexico, ECLAC and others (Spanish)
- Portuguese is being finalised

The GSGF Implementation Guide


• The GSGF Implementation Guide has been endorsed by the Statistical Commission, a move welcomed by UN-GGIM

The Global Survey on Readiness at the Country Level for Implementing the GSGF

• https://surveys.enalyzer.com/survey/linkindex?pid=rmad4d28

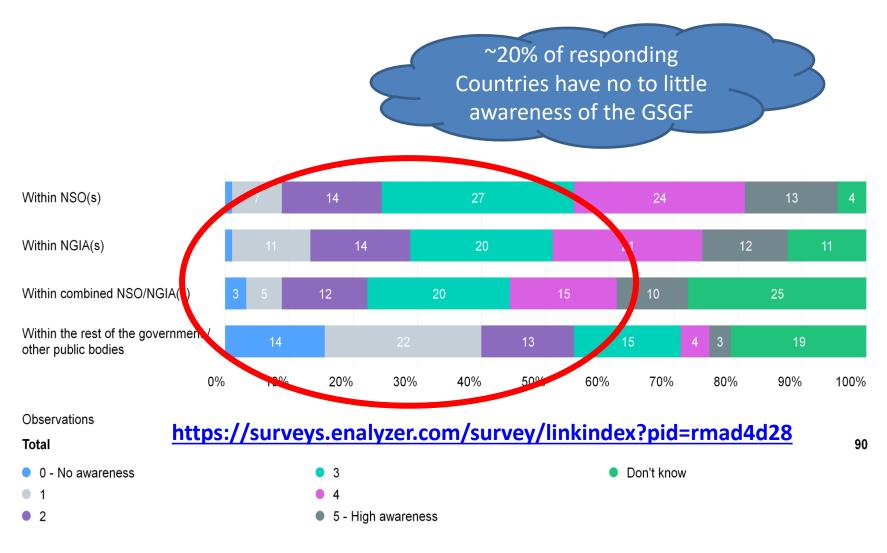
National and Regional Experiences of Implementing the GSGF

 Experiences of how the GSGF is implemented by 29 Member States and 2 Regional Commissions, including how it has assisted the response to COVID-19.





LOOKING TO THE FUTURE



- 90 complete replies were submitted from 76 Member States and 2 non-Member State observers
- 59% of Member States submitted a coordinated reply from the NSO and NGIA
- 41% of Member States submitted singular replies representing only one organisation.
- In Europe, 61% (34 of 56 countries) responded to the global survey

United Nations Expert Group on the Integration of Statistical and Geospatial Information

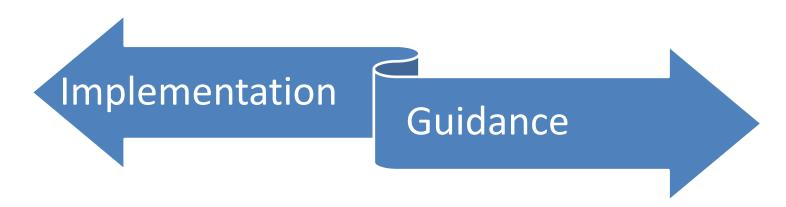
THE FUTURE FOR THE EG-ISGI

Key Questions for the EG-ISGI as we advance:

- Where are we heading?
- What is needed?
- How do we get there?
- What are our messages?
- What is the value proposition?
- What is the case for change?
- What resources do we have currently?
- What resources do we need?



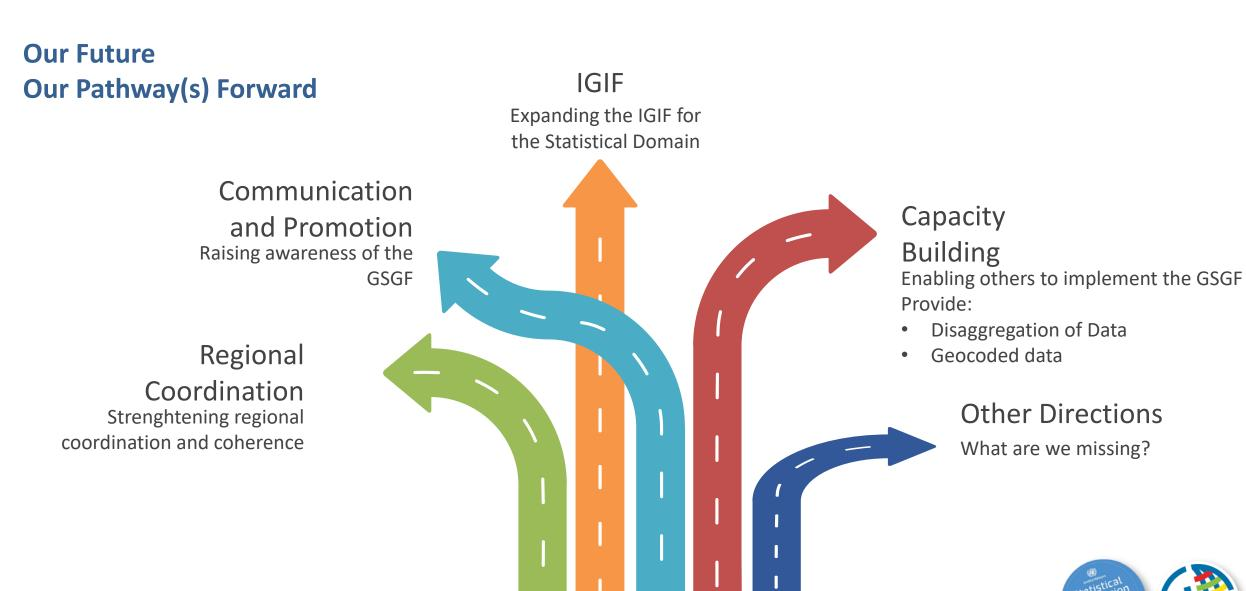
THE DIRECTION FOR THE EG-ISGI



- Ensuring the holistic use of geospatially integrated statistics
- Supporting the advance towards Data services, not just data
- Supporting custodianship of data and the evolution of NSOs and NGIAs
- Partnerships and Collaboration



THE DIRECTION FOR THE EG-ISGI



d Geospatial Information

United Nations Expert Group on the